

The State of New Hampshire Department of Environmental Services



Robert R. Scott, Commissioner

August 27, 2018

His Excellency, Governor Christopher T. Sununu and The Honorable Council State House Concord, NH 03301

AUG29'18 PM12:18 DAS

REQUESTED ACTION

Approve Thomas Pursch et. al.'s request to perform the following work on Crescent Lake, in Wolfeboro. File # 2018-01559. This project will not have significant impact on or adversely affect the values of Crescent Lake.

Replace a 4 foot x 30 foot seasonal pier with a new 6 foot x 30 foot seasonal pier to be anchored by a 6 foot x 4 foot pad, install two 6 foot x 30 foot piers with a 4 foot x 10 foot connecting walkway in a "U" configuration, and install two personal watercraft lifts along the shore on an average of 320 feet of frontage along Crescent Lake in Wolfeboro.

The New Hampshire Department of Environmental Services (NHDES) imposed the following conditions as part of this approval:

- 1. All work shall be in accordance with plans by G. Walker Magrauth dated May 13, 2018 as received by the NH Department of Environmental Services (NHDES) on May 29, 2018.
- 2. This permit is not valid and effective until it has been recorded with the appropriate county Registry of Deeds by the applicant. Prior to starting work under this permit, the permittee shall submit a copy of the recorded permit to the NHDES Wetlands Program by certified mail, return receipt requested.
- 3. All development activities associated with this project shall be conducted in compliance with applicable requirements of RSA 483-B and N.H. Code of Administrative Rules Env-Wq 1400 during and after construction.
- 4. Work shall be carried out in a time and manner to avoid disturbances to migratory waterfowl breeding and nesting areas.
- 5. Appropriate turbidity controls shall be installed prior to construction, shall be maintained during construction such that no turbidity escapes the immediate dredge area and shall remain in place until suspended particles have settled and water at the work site has returned to normal clarity.
- 6. All construction-related debris shall be placed outside of the areas subject to RSA 482-A.
- Any subdivision of the property frontage will require removal of a sufficient portion of the docking structures to comply with the dock size and density requirements in effect at the time of the subdivision.
- 8. Only those structures shown on the approved plans shall be installed or constructed along this frontage. All portions of the structures shall be at least 20 feet from the abutting property lines or the imaginary extension of those lines into the water.
- 9. No portion of the pier shall extend more than 30 feet from the shoreline at full lake elevation (Elevation 534).

His Excellency, Governor Christopher T. Sununu and The Honorable Council Page 2

- 10. All seasonal structures, including watercraft lifts, shall be removed for the non-boating season.
- 11. This permit does not allow dredging for any purpose.
- 12. The permittee may make repairs to the permitted structures as necessary, prior to the permit expiration date, provided that prior to performing any repair the permittee notifies the NHDES Wetlands Program and the Conservation Commission, in writing, of the proposed start and completion dates.
- 13. This permit shall not preclude the NHDES from initiating appropriate action if the NHDES later determines that any of the structures depicted as "existing" on the plans submitted by or on behalf of the permitted were not previously permitted or grandfathered.

EXPLANATION

The NHDES Wetlands Bureau approved this project on July 27, 2018. The NHDES supported its decision with the following findings:

- 1. This project is classified as a major project per Rule Env-Wt 303.02(d), construction of a docking facility providing 5 slips.
- 2. The need for the proposed impacts has been demonstrated by the applicant per Env-Wt 302.01.
- 3. The applicant has provided evidence which demonstrates that this proposal is the alternative with the least adverse impact to areas and environments under the department's jurisdiction per Env-Wt 302.03.
- 4. The applicant has demonstrated by plan and example that each factor listed in Env-Wt 302.04(a), Requirements for Application Evaluation, has been considered in the design of the project.
- 5. The applicant has an average of 320 feet of frontage along Crescent Lake.
- 6. A maximum of 5 slips may be permitted on this frontage per Rule Env-Wt 402.13, Frontage Over 75'.
- 7. The proposed docking facility will provide 5 slips as defined per RSA 482-A:2, VIII and, therefore, meets Rule Env-Wt 402.13.
- 8. The Department finds that because the project is not of significant public interest and will not significantly impair the resources of Crescent Lake a public hearing under RSA 482-A:8 is not required.

Application file documents are being forwarded to the Governor and Executive Council in connection with their consideration of this matter pursuant to RSA 482-A:3,II.(a) as it is a major project in public waters of the state.

We respectfully submit this request for your consideration.

1 Las

Robert R. Scott Commissioner

NHDES-W-06-012	· · · · · · · · · · · · · · · · · · ·) UL	-16INAL	
	TLANDS PERI Water Division/ Land Resource heck the status of your applie	Wetlands B es Managen	PLICATIO ureau nent		
DECEIVEN	COMPLETE			2018-01559	
MAY 2 9/2018	MAY 2.9 2018		an a	1333	
NHDES	MAT 4 3, 2010	· · ·		4 671.60	
LAND RESOURCES MANAGEMENT	······································				
Standard Review (Minimum, M				(Minimum Impact only)	
2. MITIGATION REQUIREMENT: If mitigation is required a Mitigation-Pre if Mitigation is Required, please refer to Mitigation Pre-Application Meetin	the <u>Determine if Mitigation is</u> g Date: Month: Day:	cur prior to subm Required Frequ	itting this Wetlands	Permit Application. To determine	
N/A - Mitigation is not required	<u> </u>				
Separate wetland permit applications m	ust be submitted for each mu	nicipality that we	tland impacts occu	r within.	
ADDRESS: 11 Blackberry Lane	č		TOW	N/CITY: Wolfeboro	
TAX MAP: 205	BLOCK:	LOT: 1	6	UNIT:	
USGS TOPO MAP WATERBODY NAME: C	rescent Lake		STREAM WATERS	HED SIZE: NA	
4. PROJECT DESCRIPTION: Provide a brief description of the project of your project. DO NOT reply 'See Atta Replace an existing damaged/det 6ft x 4ft anchoring pad on shore i 30ft docks with a 10ft x 4ft connec seasonal PWC lifts.	ched" in the space provided I eriorated seasoanal doc n same location, installa	below. k and anchori tion of a "U" s	ng pad with a 6f	t x 30ft seasonal dock and dock consisting of two 6ft x	
5. SHORELINE FRONTAGE:		i.			
NA This does not have shoreline fro	ntage. SHO	RELINE FRONT	AGE: ±320'		
	·	· · ·			
6. RELATED NHDES LAND RESOURC Please indicate if any of the following pe To determine if other Land Resources M	mit applications are required	and, if required,	the status of the a	pplication.	
Permit Type	Permit Required	File Numbe	· · · · · · · · · · · · · · · ·	plication Status	
Alteration of Terrain Permit Per RSA 485 Individual Sewerage Disposal per RSA 4 Subdivision Approval Per RSA 485-A Shoreland Permit Per RSA 483-B		- <u>-</u>		VED PENDING DENIED VED PENDING DENIED VED PENDING DENIED VED PENDING DENIED	
7. NATURAL HERITAGE BUREAU & DESIGNATED RIVERS: See the Instructions & Required Attachments document for instructions to complete a & b below.					
a. Natural Heritage Bureau File ID: N	нв <u>18 </u> - <u>1069 </u>				
 Designated River the project is in date a copy of the application wa N/A 	14 miles of: s sent to the <u>Local River Mar</u>	nagement Advisc	; and ary Committee: Mor	nth: Day: Year:	

Irm@des.nh.gov or (603) 271-2147 NHDES Wetlands Bureau, 29 Hazen Drive, PO Box 95, Concord, NH 03302-0095 www.des.nh.gov

••••• •

				•
APPLICANT INFORMATION (Desired permit holder)		•••		
AST NAME, FIRST NAME, M.I.: Pursch, Thomas Et. Al.				<u> </u>
RUST / COMPANY NAME:	MAILING ADDRESS:			
	······································	STATE: NI	ZIP CODE:	03110
MAIL or FAX:	PHONE:			· · ·
LECTRONIC COMMUNICATION: By initialing here:, I hereby		icate all matter	rs relative to this app	lication
	· · · · · · · · · · · · · · · · · · ·			
PROPERTY OWNER INFORMATION (If different than appl	cant)	· · ·		·
AST NAME, FIRST NAME, M.I.:	· · · · · · · · · · · · · · · · · · ·	1755 		
RUST / COMPANY NAME:	MAILING ADDRESS:	· · ·	· · · ····	•
	· · · · · · · · · · · · · · · · · · ·	STATE:	ZIP CODE:	
MAIL or FAX:	PHONE:	· . ·	-, *	. •
LECTRONIC COMMUNICATION: By initialing here, I hereby ectronically.	authorize NHDES to communi	icate all matter	s relative to this appl	ication
0. AUTHORIZED AGENT INFORMATION		<u>.</u>	* u*	
AST NAME, FIRST NAME, M.I.: G. Walker Magrauth	COMPANY	NAME:		
				`
AILING ADDRESS: 1011 Winona Road	· · · · · · · · · · · · · · · · · · ·	·.	<u>.</u>	
AAILING ADDRESS: 1011 Winona Road	· · · · · · · · · · · · · · · · · · ·			03256
······································	· · · · · · · · · · · · · · · ·	STATE: NI	i ŻIP CODE:	03256
OWNCITY: New Hampton	PHONE: 603.217.75	• • • •	I ZIP CODE:	03256
OWNCITY: New Hampton MAIL or FAX: dockpermitsplus@gmail.com LECTRONIC:COMMUNICATION: By initialing here, I hereby		55	-	
OWN/CITY: New Hampton MAIL or FAX: dockpermitsplus@gmail.com LECTRONIC:COMMUNICATION: By initialing here, I hereby lectronically. 1. PROPERTY OWNER SIGNATURE:	authorize NHDES to communi	55 cate all matter	-	
OWN/CITY: New Hampton MAIL or FAX: dockpermitsplus@gmail.com LECTRONIC:COMMUNICATION: By initialing here, I hereby ectronically. 1. PROPERTY OWNER SIGNATURE: 4/ ee the Instructions & Required Attachments document for clarific	authorize NHDES to communi	55 cate all matter	-	
OWN/CITY: New Hampton MAIL or FAX: dockpermitsplus@gmail.com LECTRONIC COMMUNICATION: By initialing here, I hereby lectronically. 1. PROPERTY OWNER SIGNATURE: ee the Instructions & Required Attachments document for clarific y signing the application, I am certifying that:	authonize NHDES to communi	55 Icate all matters	s relative to this appli	cation
OWN/CITY: New Hampton MAIL or FAX: dockpermitsplus@gmail.com LECTRONIC:COMMUNICATION: By initialing here, I hereby ectronically. 1. PROPERTY OWNER SIGNATURE: ee the Instructions & Required Attachments document for clarific y signing the application, I am certifying that: 1. I authorize the applicant and/or agent indicated on this form upon request, supplemental information in support of this p	authorize NHDES to communi ation of the below stateme to act in my behalf in the p remit application.	55 Incate all matters Ints	s relative to this appli this application, a	ication nd to furnish
OWN/CITY: New Hampton MAIL or FAX: dockpermitsplus@gmail.com LECTRONIC COMMUNICATION: By initialing here, I hereby ectronically. 1. PROPERTY OWNER SIGNATURE: ee the Instructions & Required Attachments document for clarific y signing the application, I am certifying that: 1. I authorize the applicant and/or agent indicated on this form upon request, supplemental information in support of this p 2. I have reviewed and submitted information & attachments of	authorize NHDES to communi ation of the below stateme to act in my behalf in the p ermit application. butlined in the Instructions a	55 Incate all matters Ints Drocessing of and Required	s relative to this appli this application, a	ication nd to furnish
OWN/CITY: New Hampton MAIL or FAX: dockpermitsplus@gmall.com LECTRONIC:COMMUNICATION: By initialing here, I hereby lectronically. 1. PROPERTY OWNER SIGNATURE: ee the Instructions & Required Attachments document for clarific y signing the application, I am certifying that: 1. I authorize the applicant and/or agent indicated on this form upon request, supplemental information in support of this p 2. I have reviewed and submitted information & attachments of 3. All abutters have been identified in accordance with RSA 4	authorize NHDES to communi- ation of the below stateme to act in my behalf in the p ermit application. butlined in the Instructions a 82-A:3, I and Env-Wt 100-9	55 Incate all matters Ints Drocessing of and Required 100.	s relative to this application, and Attachment docum	ication nd to furnish
OWN/CITY: New Hampton MAIL or FAX: dockpermitsplus@gmail.com LECTRONIC: COMMUNICATION: By initialing here, I hereby lectronically. 1. PROPERTY OWNER SIGNATURE: ee the Instructions & Required Attachments document for clarific y signing the application, I am certifying that: 1. I authorize the applicant and/or agent indicated on this form upon request, supplemental information in support of this p 2. I have reviewed and submitted information & attachments c 3. All abutters have been identified in accordance with RSA 44 4. I have read and provided the required information outlined is 5. I have read and understand Env-Wt 302.03 and have chose	authorize NHDES to communi- ation of the below stateme to act in my behalf in the p remit application. butlined in the Instructions a 82-A:3, I and Env-Wt 100-9 in Env-Wt 302.04 for the ap en the least impacting alter	55 icate all matters nts processing of and Required 100. pplicable proje native.	s relative to this application, and Attachment document type.	cation nd to furnish nent.
OWN/CITY: New Hampton MAIL or FAX: dockpermitsplus@gmail.com LECTRONIC:COMMUNICATION: By initialing here, I hereby ectronically. 1. PROPERTY OWNER SIGNATURE: ee the Instructions & Required Attachments document for clarific y signing the application, I am certifying that: 1. I authorize the applicant and/or agent indicated on this form upon request, supplemental information in support of this p 2. I have reviewed and submitted information & attachments c 3. All abutters have been identified in accordance with RSA 44 4. I have read and provided the required information outlined is 5. I have read and understand Env-Wt 302.03 and have chose 6. Any structure that I am proposing to repair/replace was eith	authorize NHDES to communi- ation of the below stateme to act in my behalf in the p remit application. butlined in the Instructions a 82-A:3, I and Env-Wt 100-9 in Env-Wt 302.04 for the ap en the least impacting alter	55 icate all matters nts processing of and Required 100. pplicable proje native.	s relative to this application, and Attachment document type.	nd to furnish
OWN/CITY: New Hampton MAIL or FAX: dockpermitsplus@gmail.com LECTRONIC COMMUNICATION: By initialing here, I hereby ectronically. 1. PROPERTY OWNER SIGNATURE: ee the Instructions & Required Attachments document for clarific y signing the application, I am certifying that: 1. I authorize the applicant and/or agent indicated on this form upon request, supplemental information in support of this p 2. I have reviewed and submitted information & attachments c 3. All abutters have been identified in accordance with RSA 44 1. have read and provided the required information outlined is 5. I have read and understand Env-Wt 302.03 and have chose 6. Any structure that I am proposing to repair/replace was eith grandfathered per Env-Wt 101.47. 7. I have submitted a Request for Project Review (RPR) Form (SHPO) at the NH Division of Historical Resources to ident	authorize NHDES to communi- ation of the below stateme to act in my behalf in the p ermit application. butlined in the Instructions a 82-A:3, I and Env-Wt 100-9 in Env-Wt 302.04 for the ap en the least impacting altern er previously permitted by a (www.nh.gov/nhdhr/review	55 icate all matters nts processing of and Required 000. (pplicable proje native. the Wetlands v) to the NH S	this application, and Attachment document type. Bureau or would to State Historic Press	ication nd to furnish nent. pe considered ervation Office
OWN/CITY: New Hampton MAIL or FAX: dockpermitsplus@gmail.com LECTRONIC COMMUNICATION: By initialing here, I hereby ectronically. 1. PROPERTY OWNER SIGNATURE: ee the Instructions & Required Attachments document for clarific y signing the application, I am certifying that: 1. I authorize the applicant and/or agent indicated on this form upon request, supplemental information in support of this p 2. I have reviewed and submitted information & attachments c 3. All abutters have been identified in accordance with RSA 44 4. I have read and provided the required information outlined if 5. I have read and understand Env-Wt 302.03 and have chose 6. Any structure that I am proposing to repair/replace was eith grandfathered per Env-Wt 101.47. 7. I have submitted a Request for Project Review (RPR) Form (SHPO) at the NH Division of Historical Resources to ident with the lead federal agency for NHPA 106 compliance. 8. I authorize NHDES and the municipal conservation commis	authorize NHDES to communi- ation of the below stateme to act in my behalf in the p remit application. butlined in the Instructions a 82-A:3. I and Env-Wt 100-9 in Env-Wt 302.04 for the ap en the least impacting altern er previously permitted by a (www.nh.gov/nhdhr/review ify the presence of historical esion to inspect the site of the	55 Icate all matters ints processing of and Required 000. pplicable proje native. the Wetlands v) to the NH S al/ archeologi he proposed	this application, and Attachment document type. Bureau or would to State Historic Press cal resources while project.	ication nd to furnish nent. be considered ervation Office e coordinating
OWN/CITY: New Hampton MAIL or FAX: dockpermitsplus@gmail.com LECTRONIC COMMUNICATION: By initialing here, I hereby ectronically. 1. PROPERTY OWNER SIGNATURE: ee the Instructions & Required Attachments document for clarific y signing the application, I am certifying that: 1. I authorize the applicant and/or agent indicated on this form upon request, supplemental information in support of this p 2. I have reviewed and submitted information & attachments c 3. All abutters have been identified in accordance with RSA 44 1 have read and provided the required information outlined is 5. I have read and understand Env-Wt 302.03 and have chose 6. Any structure that I am proposing to repair/replace was eith grandfathered per Env-Wt 101.47. 7. I have submitted a Request for Project Review (RPR) Form (SHPO) at the NH Division of Historical Resources to ident with the lead federal agency for NHPA 106 compliance. 8. I authorize NHDES and the municipal conservation commis 9. I have reviewed the Information being submitted and that to	authorize NHDES to communi- ation of the below stateme to act in my behalf in the p ermit application. butlined in the Instructions a 82-A:3, I and Env-Wt 100-9 in Env-Wt 302.04 for the ap en the least impacting alter er previously permitted by a (<u>www.nh.gov/nhdhr/review</u> ify the presence of historica ssion to inspect the site of the the best of my knowledge	55 Incate all matters ints processing of and Required 900. (pplicable proje native. the Wetlands v) to the NH S al/ archeologi the proposed the informati	s relative to this appli this application, al Attachment docur ect type. Bureau or would to State Historic Press cal resources while project. on is true and accu	nd to furnish nent. De considered ervation Office e coordinating urate.
 OWN/CITY: New Hampton MAIL or FAX: dockpermitsplus@gmail.com LECTRONIC COMMUNICATION: By initialing here, I hereby ectronically. 1. PROPERTY OWNER SIGNATURE:	authorize NHDES to communi- ation of the below stateme to act in my behalf in the p permit application. butlined in the Instructions a 82-A:3, I and Env-Wt 100-9 in Env-Wt 302.04 for the ap en the least impacting alter er previously permitted by a (<u>www.nh.gov/nhdhr/review</u> ify the presence of historica ssion to inspect the site of the base of my knowledge presented information to the in legal action.	55 Incate all matters ints processing of and Required 000. pplicable project native. the Wetlands v) to the NH S al/ archeologi the proposed the informati e New Hamps	s relative to this appli this application, an Attachment docur ect type. Bureau or would t State Historic Press cal resources while project. on is true and accu shire Department o	ication nd to furnish nent. De considered ervation Office e coordinating urate.
 OWINCITY: New Hampton MAIL or FAX: dockpermitsplus@gmail.com LECTRONIC COMMUNICATION: By initialing here, I hereby ectronically. 1. PROPERTY OWNER SIGNATURE:	authorize NHDES to communi- ation of the below stateme to act in my behalf in the p permit application. butlined in the Instructions a 82-A:3, I and Env-Wt 100-9 in Env-Wt 302.04 for the ap en the least impacting alter er previously permitted by (www.nh.gov/nhdhr/review ify the presence of historica ssion to inspect the site of the base of my knowledge presented information to the in legal action. onal state, local or federal	55 Incate all matters ints processing of and Required 000. pplicable project and the Wetlands al/ archeologi the proposed the informati e New Hamps permits which	s relative to this appli this application, an Attachment docur ect type. Bureau or would to State Historic Press cal resources while project. on is true and accu- shire Department of n I am responsible	ication nd to furnish nent. De considered ervation Office e coordinating urate. of for obtaining.
 OWN/CITY: New Hampton MAIL or FAX: dockpermitsplus@gmail.com LECTRONIC COMMUNICATION: By initialing here, I hereby ectronically. 1. PROPERTY OWNER SIGNATURE:	authorize NHDES to communi- ation of the below stateme to act in my behalf in the p permit application. butlined in the Instructions a 82-A:3, I and Env-Wt 100-9 in Env-Wt 302.04 for the ap en the least impacting alter er previously permitted by (www.nh.gov/nhdhr/review ify the presence of historica ssion to inspect the site of the base of my knowledge presented information to the in legal action. onal state, local or federal	55 Incate all matters ints processing of and Required 000. oplicable project native. the Wetlands al/ archeologi the proposed the informati e New Hamps permits which HDES corres	s relative to this appli this application, an Attachment docur ect type. Bureau or would to State Historic Press cal resources while project. on is true and accu shire Department of h I am responsible pondence. NHDES	ication nd to furnish nent. be considered ervation Office e coordinating urate. of for obtaining. 5 will not
 MAIL or FAX: dockpermitsplus@gmail.com ELECTRONIC COMMUNICATION: By initialing here	authorize NHDES to communi- ation of the below stateme to act in my behalf in the p permit application. butlined in the Instructions a 82-A:3, I and Env-Wt 100-9 in Env-Wt 302.04 for the ap en the least impacting alter er previously permitted by (www.nh.gov/nhdhr/review ify the presence of historica ssion to inspect the site of the base of my knowledge presented information to the in legal action. onal state, local or federal	55 icate all matters nts processing of and Required 000. pplicable proje native. the Wetlands v) to the NH S al/ archeologi the proposed the informati e New Hamps permits which HDES correst	s relative to this appli this application, an Attachment docur ect type. Bureau or would to State Historic Press cal resources while project. on is true and accu- shire Department of n I am responsible	ication nd to furnish nent. be considered ervation Office e coordinating urate. of for obtaining. 5 will not

azen Drive, PO Bo www.des.nh.gov

.

.

.

.

NHDES-W-06	-012
1	

UNICÍDAL SICNATUDI

•

١.

、		INATURES		·
12	. CONSERVATION CO	MISSION SIGNATU	RE	· · · · ·
ne signature below certifies that the r Waives its right to intervene per RS Believes that the application and su Has no objection to permitting the p	6A 482-A:11; ubmitted plans accurately			, and:
		· · · · · · · · · · · · · · · · · · ·		[
		· ·		
		· _ ·	• •	
	Pi	int name legibly		Date
			-	
DIRECTIONS FOR CONSERVATI	ON COMMISSION		· · ·	
I. Expedited review ONLY requires	that the conservation co	mmission's signature	is obtained in the	space above.
2. Expedited review requires the Co application to the Town/City Clerk fo	onservation Commission			
 The Conservation Commission n for any reason, the application is no review time frame. 				
·	· · · · · · · · · · · · · · · ·	,	· · · · · · · · · · · · · · · · · · ·	
			Ē	~
1.				
	13. TOWN / CITY CL			·
required by Chapter 482-A:3 (amer ailed plans, and four USGS location	nded 2014), I hereby certing maps with the town/city	fy that the applicant h indicated below.	as filed four applic	ation forms, four
required by Chapter 482-A:3 (amer ailed plans, and four USGS location Natricia M. Waterman	nded 2014), I hereby certi	fy that the applicant h indicated below.	as filed four applic	sation forms, four $5-25-(8)$
Datrice M. Waterman	nded 2014), I hereby certing maps with the town/city	fy that the applicant h indicated below.	as filed four applic	
required by Chapter 482-A:3 (ameritatiled plans, and four USGS location which we have a second plane of the second plane of t	Add 2014), I hereby certine maps with the town/city BHTCID M-WA Print name legibly LERK: ted Review" is checked of the permit application, b all application form and attachments to NHDES by mail or here by of the application with control of the application of the loc rd; and	fy that the applicant h indicated below.	ervation Commissi the expedited revi ure space provider o that the applican ttachments to each bard of Selectmen	5-25-(8 Date ion signature is ew time. d above; at may submit the n of the following or Town/City
 ailed plans, and four USGS location Autucia M. Waterman Matricia M. Waterman MCity Clerk Signature DIRECTIONS FOR TOWN/CITY CL Per RSA 482-A:3,1 1. For applications where "Expedinot present, NHDES will accept 2. IMMEDIATELY sign the original 3. Return the signed original appliation form and attachmer 4. IMMEDIATELY distribute a cop bodies: the municipal Conserva Council), and the Planning Boa 5. Retain one copy of the application 	Add 2014), I hereby certine maps with the town/city BHTCID M-WA Print name legibly LERK: ted Review" is checked of the permit application, b all application form and attachments to NHDES by mail or here by of the application with control of the application of the loc rd; and	fy that the applicant h indicated below.	ervation Commissi the expedited revi ure space provider o that the applican ttachments to each bard of Selectmen	5-25-(8 Date ion signature is ew time. d above; it may submit the n of the following or Town/City
 tailed plans, and four USGS location Matrixia M. Waterman wn/City Clerk Signature DIRECTIONS FOR TOWN/CITY CL Per RSA 482-A:3,1 1. For applications where "Expedine to present, NHDES will accepted in the present, NHDES will accepted in the signed original application form and attachmer 3. Return the signed original appliapplication form and attachmer 4. IMMEDIATELY distribute a cop bodies: the municipal Conserva Council), and the Planning Boa 5. Retain one copy of the application 	Add 2014), I hereby certine maps with the town/city BHTCID M-WA Print name legibly ERK: ted Review" is checked of t the permit application, b all application form and attachments to NHDES by mail or the application with control of the application	fy that the applicant h indicated below.	ervation Commissi the expedited revi ure space provide o that the applican ttachments to each bard of Selectmen and make them re	5-25-(8 Date ion signature is ew time. d above; it may submit the n of the following or Town/City easonably

Irm@des.nh.gov or (603) 271-2147 NHDES Wetlands Bureau, 29 Hazen Drive, PO Box 95, Concord, NH 03302-0095 www.des.nh.gov ۰.

.

NHDES-W-06-012				
14. IMPACT AREA:		· · · · ·	·-	
For each jurisdictional area that will <u>Permanent</u> : impacts that will remain	be/has been impacted, provide squa	are feet and, if applica	able, linear feet of impact	
	remain (and will be restored to pre-	construction conditior	ns) after the project is complete.	
	PERMANENT Sq. Ft. / Lin. Ft.		TEMPORARY Sq. FL / Lin. Ft.	
Forested wetland	· · · · · · · · · · · · · · · · · · ·		1	ATF
Scrub-shrub wetland	· · · · · · · · · · · · · · · · · · ·			ATF
Emergent wetland		ATF	· · · · · · · · · · · · · · · · · · ·	ATF
Wet meadow			-	
Intermittent stream	· · · · · · ·		······································	
Perennial Stream / River	1		/	
Lake / Pond	58 / 18		460 /	ATF
Bank - Intermittent stream	1		I.	
Bank - Perennial stream / River	. /	ATF	1	ATF
Bank - Lake / Pond				
Tidal water	<u>, </u>		1	
Salt marsh			·· · · · · · · · · · · · · · · · · · ·	
Sand dune	· · ·	ATF		
Prime wetland			· · · · · · · · · · · · · · · · · · ·	
Prime wetland buffer	······································	ATF		
Undeveloped Tidal Buffer Zone (TBZ)				
Previously-developed upland in TBZ				
Docking - Lake / Pond			······································	
Docking - River	····			
Docking - Tidal Water				
Vernal Pool		ATF	-	
TOTAL	58 / 18		460 /	
15. APPLICATION FEE: See the I	nstructions & Required Attachments	document for further	instruction	
	of \$ 200 Iculate using the below table below It and Temporary (non-docking)	58 sg. ft.	X \$0.20 = \$ 11.6	
iempora	ry (seasonal) docking structure:	460 sq. ft.	X \$1.00 = <u>\$460'</u>	
	Permanent docking structure:	sq. ft.	X \$2.00 = <u>\$</u>	
Proje	cts proposing shoreline structure	s (including docks)	add \$200 = <u>\$ 200</u>	<u></u>
1954 - C.	· · ·		Total = _\$	
The Applica	tion Fee is the above calculated Tot	al or \$200, whichever	is greater = \$671.60 /	
	····			

.

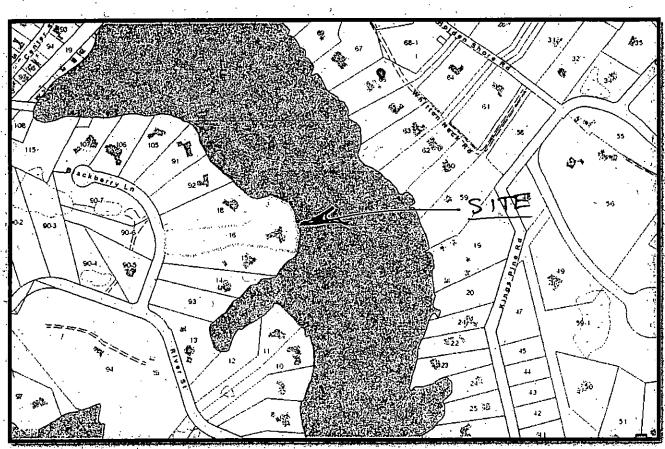
١

.


Im@des.nh.gov or (603) 271-2147 NHDES Wetlands Bureau, 29 Hazen Drive, PO Box 95, Concord, NH 03302-0095 www.des.nh.gov

Pursch, Thomas Et. Al.


Wolfeboro Tax Map/Lot # 205/16



ECEIVE] [] MAY 2 9 2018 NHDES LAND RESOURCES MANAGEMENT



USGS Locus



DECEIVED MAY 2 9 2018 NHDES LAND RESOURCES MANAGEMENT

New Hampshire Natural Heritage Bureau

Date: 4/4/2018

Walker Magrauth 1011 Winona Road new Hampton, NH 03256

From: NH Natural Heritage Bureau

To:

Re: Review by NH Natural Heritage Bureau of request dated 4/4/2018

NHB File ID: NHB18-1069

Applicant: G. Walker Magrauth

Location: Tax Map(s)/Lot(s): 205-16 Wolfeboro


Project Description:

Removal of an existing seasonal dock and anchoring pad, installation of a 6ft x 30 ft seasonal dock with 4ft x 6ft anchoring pad on shore in same location, installation of a "U" shape seasonal dock consisting of two 6ft x 30ft docks with a 10ft x 4ft connector at shore. Install two concrete pads for new dockage and install two seasonal PWC lifts.

The NH Natural Heritage database has been checked for records of rare species and exemplary natural communities near the area mapped below. The species considered include those listed as Threatened or Endangered by either the state of New Hampshire or the federal government. We currently have no recorded occurrences for sensitive species near this project area.

A negative result (no record in our database) does not mean that a sensitive species is not present. Our data can only tell you of known occurrences, based on information gathered by qualified biologists and reported to our office. However, many areas have never been surveyed, or have only been surveyed for certain species. An on-site survey would provide better information on what species and communities are indeed present.

This report is valid through 4/3/2019.



DRED/NHB 172 Pembroke Road Concord NH 03301



MAP OF PROJECT BOUNDARIES FOR NHB FILE ID: NHB18-1069



Department of Resources and Economic Development Division of Forests and Lands (603) 271-2214 fax: 271-6488 DRED/NHB 172 Pembroke Road Concord NH 03301

Pursch, Thomas Et. Al.

Wolfeboro Tax Map/Lot # 205/16

Abutter Notifications

Lot #205/15: Lynch, Diane M. Rvcbl Trust

Lot #205/18: Jakle, Richard & Patricia

