

## The State of New Hampshire

# **Department of Environmental Services**

# Robert R. Scott, Commissioner



May 30, 2018

His Excellency, Governor Christopher T. Sununu and The Honorable Council State House Concord, NH 03301

#### REQUESTED ACTION

Approve Sherry Degruttola Revocable Trust's request to perform the following work on Lake Winnipesaukee, in Meredith. File # 2015-01480. This project will not have significant impact on or adversely affect the values of Lake Winnipesaukee.

The Applicant requests that the permit be amended to widen the boat slip to the standard 12 foot width and replace the existing boathouse with a seasonal canopy.

The New Hampshire Department of Environmental Services (NHDES) imposed the following conditions as part of this approval:

- All work shall be in accordance with plans by Watermark Marine Construction dated April 4, 2018, as received by NHDES on April 5, 2018.
- This permit is not valid and effective until it has been recorded with the appropriate county Registry of Deeds by the applicant. Prior to starting work under this permit, the permittee shall submit a copy of the recorded permit to the NHDES Wetlands Program by certified mail, return receipt requested.
- 3. All development activities associated with this project shall be conducted in compliance with applicable requirements of RSA 483-B and N.H. Code of Administrative Rules Env-Wg 1400 during and after construction.
- 4. Work shall be carried out in a time and manner to avoid disturbances to migratory waterfowl breeding and nesting areas.
- Appropriate turbidity controls shall be installed prior to construction, shall be maintained during construction such that no turbidity escapes the immediate dredge area and shall remain in place until suspended particles have settled and water at the work site has returned to normal clarity.
- 6. All construction-related debris shall be placed outside of areas subject to RSA 482-A jurisdiction.
- 7. Any subdivision of the property frontage will require removal of a sufficient portion of the docking structures to comply with the dock size and density requirements in effect at the time of the subdivision.
- 8. Only those structures shown on the approved plans shall be installed or constructed along this frontage. All portions of the structures, including the breakwater toe of slope, shall be at least 20 feet from the abutting property lines or the imaginary extension of those lines into the water.
- 9. Cribs shall not exceed 6 feet long by 4 feet wide, and shall be of sufficient height to support the docking structure above normal full lake level (Elev. 504.32).
- 10. Crib material shall be timber, concrete, or other non-toxic material, and of such size and spacing as necessary to completely contain the ballast.
- 11. The minimum clear spacing between cribs shall be 12 feet.
- 12. All seasonal structures shall be removed for the non-boating season.

- 13. The canopy, including the support frame and cover, shall be designed and constructed to be readily removed at the end of the boating season and the flexible canopy shall be removed for the non-boating season.
- 14. The repairs shall maintain the size, location, and configuration of the pre-existing structures.
- 15. This permit does not allow dredging for any purpose.

#### **EXPLANATION**

The NHDES Wetlands Bureau approved this project on April 30, 2018. The NHDES supported its decision with the following findings:

- 1. This project is classified as a major project per Rule Env-Wt 303.02(d), modification of a docking facility associated with a breakwater.
- 2. The applicant has an average of 100 feet of frontage along Lake Winnipesaukee.
- 3. A maximum of 2 slips may be permitted on this frontage per Rule Env-Wt 402.13, Frontage Over 75'.
- 4. The pre-existing docking facility provided 3 slips as defined per RSA 482-A:2, VIII.
- 5. The proposed docking facility will continue to provide 3 slips as defined per RSA 482-A:2, VIII.
- The removal of the boathouse over public waters and construction of a seasonal canopy will bring the frontage into compliance with Rule Env-Wt 402.09, Structures Disallowed.
- 7. The Department finds that because the project is not of significant public interest and will not significantly impair the resources of Lake Winnipesaukee a public hearing under RSA 482-A:8 is not required.

Application file documents are being forwarded to the Governor and Executive Council in connection with their consideration of this matter pursuant to RSA 482-A:3,II.(a) as it is a major project in public waters of the state.

We respectfully submit this request for your consideration.

Robert R. Scott

Commissioner



# DEPARTMENT OF ENVIRONMENTAL SERVICES LAND RESOURCES MANAGEMENT WETLANDS BUREAU

29 Hazen Drive, PO Box 95, Concord, NH 03302-0095 Phone: (603) 271-2147 Fax: (603) 271-6588 http://des.nh.gov/organization/divisions/water/wetlands



# PERMIT APPLICATION

		•	2015-01480		
in iii i	COMPLETE		1477		
JUN 16 2015 P	JUN 1 6 2015		304		
NHDES		·			
LAND RESOURCES MANAGEMENT			S6Z		
1. REVIEW TIME: Indicate your Review Time below. Refe	r to Guidance Document A for ins	tructions.			
Standard Review (Minimum,	Minor or Major Impact)	Expedited	Review (Minimum Impact)		
2. PROJECT LOCATION: Separate applications must be filed with	each municipality that jurisdiction	nal impacts will occur in.			
ADDRESS: 83 SPINOL	E PT. ROAD		TOWN/CITY: MEREDITH		
TAX MAP: U-24	BLOCK:	LOT: 27	UNIT:		
USGS TOPO MAP WATERBODY NAME:	SINN I PESAUKE	E □ NA STREAM WAT	ERSHED SIZE:		
LOCATION COORDINATES (If known):		☐ Latifu	ide/Longitude UTM State Plane		
3. PROJECT DESCRIPTION: Provide a brief description of the project of your project. DO NOT reply "See Atta			eded to provide a detailed explanation		
	LER CRANK-UP	SCASONAL	DOCK (GRANDFATHERE DOCK. NO OTHER HIRE FRONT LOT		
4. RELATED PERMITS, ENFORCEME	NT, EMERGENCY AUTHORIZA	TION, SHORELAND, ALT	TERATION OF TERRAIN, ETC		
	素がない				
5. NATURAL HERITAGE BUREAU & See the Instructions & Required Attachn		complete a & b below.	1		
a. Natural Heritage Bureau File ID: N	NHB		. /		
<ul> <li>Designated River the project is in date a copy of the application was</li> </ul>	n ¼ miles of:as sent to Local River Advisory Co	; and ; and ; and ; and ; ; and	y: Year:		
ΠNA		_			

6. APPLICANT INFORMATION (Desired permit holder)				·		
LAST NAME, FIRST NAME, M.L. SHERRY	DEG	eutte	CLA			
TRUST COMPANY NAME: SHORRY REV. TI	eust	MAILING AD	DDRESS:			
TOWNICITY: HUDSON				STATE:	(H	ZIP CODE: 0305/
EMAIL or FAX:		PHONE				
ELECTRONIC COMMUNICATION: By initialing here:,	I hereby author	orize DES to	communicate	e all matters rel	ative to t	his application electronical
7. PROPERTY OWNER INFORMATION (If different tha	n applicant	)	· · · · · · · · · · · · · · · · · · ·	. :		-
LAST NAME, FIRST NAME, M.L. SHERRY D	E6RU	1710	A		¥	
TRUSTICOMPANY NAME SHEERY REV.	TRUST	MAILING A	DDRESS:	10.1 Q-17 Z.	Seyn Fragin	
TOWN/CITY: HUUSONS				STATE: N	H.	ZIP CODE:
EMAIL or FAX:			PHONE		. 4.	- N
ELECTRONIC COMMUNICATION: By initialing here	l hereby autho	rize DES to	communicate	all matters rela	ative to t	his application electronically
8. AUTHORIZED AGENT INFORMATION			· .		-	
LAST NAME, FIRST NAME, M.I.: GRAHAM	TEREN	CE	COMPANY	NAME:	KS	UNCINITO
MAILING ADDRESS: 45 D. W. HIGH	WAY					: :
TOWN/CITY: MERCOITH				STATE: N	4	ZIP CODE: 03253
EMAIL OF FAX: DOCKSUNL & HOTTH	Hil.Co	HONE:	603	455	68	47
ELECTRONIC COMMUNICATION: By initialing here 16, I	hereby autho	rize DES to	communicate	all matters rela	ative to t	nis application electronically
PROPERTY OWNER SIGNATURE:     See the Instructions & Required Attachments document for	r clarification	of the belo	ow statemen	ıts	,	
By signing the application, I am certifying that:						· · · · · · · · · · · · · · · · · · ·
I authorize the applicant and/or agent indicated on the upon request, supplemental information in support of the control				rocessing of t	his app	lication, and to furnish
2. I have reviewed and submitted information & attach	ments outline	ed in the In	structions a		Attachm	ent document.
All abutters have been identified in accordance with		•				
<ol> <li>I have read and provided the required information of</li> <li>I have read and understand Env-Wt 302.03 and have</li> </ol>					ot type.	
Any structure that I am proposing to repair/replace v grandfathered per Env-Wt 101.47.					Bureau	or would be considered
7. I have submitted a copy of the application materials	to the NH St	tate Histori	c Preservati	on Officer.		·
8. I authorize DES and the municipal conservation con						
9. I have reviewed the information being submitted and		-				
I understand that the willful submission of falsified Environmental Services is a criminal act, which n	nay result in	legal action	on.			
<ol> <li>I am aware that the work I am proposing may req obtaining.</li> </ol>				·		·
The mailing addresses I have provided are up to forward returned mall.			·			
may felynd rola	GARY	DOGK	entol	A	- 11	
Lang Woffeldela	SHET	ery D	E GRU	A	5  U	11.5 Refler
Property Owner Stonature	Print name led	vidic		19	ata /	CH 15

## MUNICIPAL SIGNATURES

•	10. CONSERVAT	TION COMMISS	ION SIGNATURE	•				
The signature below certifies that the municipal conservation commission has reviewed this application, and:  1. Waives its right to intervene per RSA 482-A:11;  2. Believes that the application and submitted plans accurately represent the proposed project; and  3. Has no objection to permitting the proposed work.								
<b>二</b>			•	,				

Print name legibly

#### **DIRECTIONS FOR CONSERVATION COMMISSION**

- 1. Expedited review ONLY requires that the conservation commission's signature is obtained in the space above.
- 2. The Conservation Commission signature should be obtained prior to the submittal of the original application and four copies to the town/city clerk for mailing to the DES.
- 3. The Conservation Commission may refuse to sign. If the Conservation Commission does not sign this statement for any reason, the application is not eligible for expedited review and the application will reviewed in the standard review time frame.

#### 11. TOWN / CITY CLERK SIGNATURE

As required by Chapter 482-A:3 (amended 1991), I hereby certify that the applicant has filed five application forms, five detailed plans, and five USGS location maps with the town/city indicated below and I have received and retained certified postal receipts (or copies) for all abutters identified by the applicant.

Townweity Clerk Signature

Authorized Commission Signature

Stephanie Stonl

Print name legibly

Meredun

Town/City

6/12/15

Date

Date

#### DIRECTIONS FOR TOWN/CITY CLERK:

Per RSA 482-A:3,I(d):

- 1. For applications where "Expedited Review" is checked on page 1, accept the application for mailing only if the Conservation Commission signature has been sought;
- Collect the postal receipts demonstrating that all abutters and the Local Advisory Committee were sent proper notice;
- 3. Collect any administrative fees, not to exceed \$10 plus the cost of postage by certified mail (RSA 482-A:3,I).
- IMMEDIATELY sign the original application and four copies in the signature space provided above;
- 5. Retain one copy of the application form, one complete set of attachments and the postal receipts demonstrating that all abutters and the Local River Advisory Committee were notified and make them reasonably accessible to the public;
- 6. IMMEDIATELY distribute a copy of the application with one complete set of attachments to each of the following bodies: the municipal Conservation Commission, the local governing body (Board of Selectmen or Town/City Council), and the Planning Board in accordance with RSA 482-A:3, I; and
- 7. IMMEDIATELY send the ORIGINAL application form, one complete set of attachments and filing fee, by CERTIFIED MAIL to the NHDES Wetlands Bureau at the address indicated on page 1 of this application. (DO NOT HOLD FOR CONSERVATION COMMISSION SIGNATURE).

### 12'IMPACT AREA:

JURISDICTIONAL AREA

Forested wetland

For each jurisdictional area that will be/has been impacted, provide square feet and, if applicable, linear feet of impact <u>Permanent</u>: impacts that will remain after the project is complete.

PERMANENT

Sq. Ft. / Lin. Ft.

<u>Temporary</u>: impacts not intended to remain (and will be restored to pre-construction conditions) after the project is complete. <u>After-the-fact (ATF)</u>: work completed prior to receipt of this application by DES. Check box to indicate ATF.

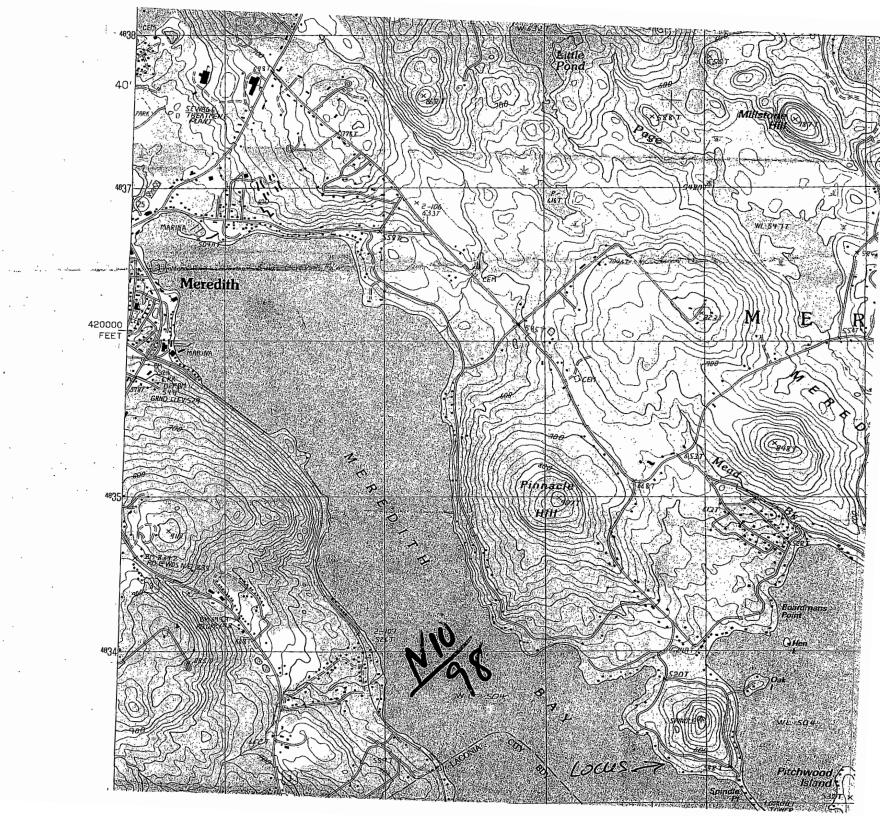
☐ ATF

Scrub-shrub wetland		ATF				-	ATF
Emergent wetland	•	ATF					ATF
Wet meadow	,	☐ ATF					ATF
Intermittent stream		ATF					ATF
Perennial Stream / River	1	☐ ATF			/		ATF
Lake / Pond	. 1	☐ ATF			1		ATF
Bank - Intermittent stream		ATF			1		ATF
Bank - Perennial stream / River	. 1	☐ ATF,			1		ATF
Bank - Lake / Pond	. 1.	ATF			1		ATF
Tidal water	. 1	☐ ATF			1		ATF
Salt marsh		☐ ATF					ATF
Sand dune		ATF					ATF
Prime wetland		ATF		-			ATF
Prime wetland buffer		ATF					ATF
Undeveloped Tidal Buffer Zone (TBZ)		ATF					ATF
Previously-developed upland in TBZ	· · · · · · · · · · · · · · · · · · ·	ATF		,			ATF
Docking - Lake / Pond		ATF		104	saf	-1	ATF
Docking - River		ATF					ATF
Docking - Tidal Water		☐ ATF					ATF
TOTAL	. /				1		
13. APPLICATION FEE: See the Instructions & Required Attachments document for further instruction							
☐ Minimum Impact Fee: Flat fee of ☐ Minor or Major Impact Fee: Cal				•			
	t and Temporary (non-docking)		sq. ft. X	\$0.20 =	\$		
Temporar	y (seasonal) docking structure:	EASO C	sq. ft. X		\$	104-	_
	Permanent docking structure:		sq. ft. X		\$		_
Projects proposing shoreline structures (including docks) add \$200 =					200,0	2	
		,	,,	Total =			_
The Application Fee is the above calculated Total or \$200, whichever is greater = \$					<u>*</u>		
Descrit Application Valid well 04/004	=						

**TEMPORARY** 

Sq. Ft. / Lin. Ft.

☐ ATF



To:

Melissa Coppola

PO Box 1856 Concord, NH 03302 Date: 8/4/2014

From: NH Natural Heritage Bureau

Re:

Review by NH Natural Heritage Bureau of request dated 8/4/2014

NHB File ID: NHB14-2866

Applicant: Terry Graham

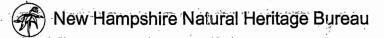
Location: Tax Map(s)/Lot(s): map u-24, lot 27
Meredith

Project Description: repair existing dock but changing shape slightly

The NH Natural Heritage database has been checked for records of rare species and exemplary natural communities near the area mapped below. The species considered include those listed as Threatened or Endangered by either the state of New Hampshire on the federal government. We currently have no recorded occurrences for sensitive species near this project area.

A negative result (no record in our database) does not mean that a sensitive species is not present. Our data can only tell you of known occurrences, based on information gathered by qualified biologists and reported to our office. However, many areas have never been surveyed, or have only been surveyed for certain species. An on-site survey would provide better information on what species and communities are indeed present.

This report is valid through 8/3/2015.




## MAP OF PROJECT BOUNDARIES FOR NHB FILE ID: NHB14-2866



(603) 279 3116





45 0 22 rt Avent Avent Berling at American No. 1025)

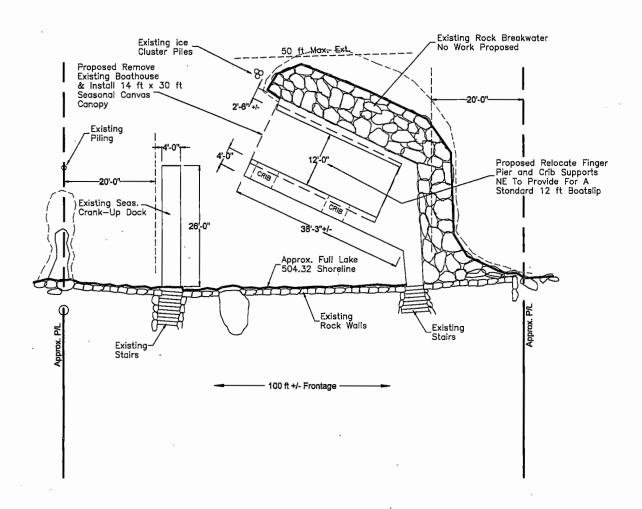
HALLEN THE SCHUARZE WILLIAM JHARD WAYAE PA 19067 5336 100,44 STALL A BUILDING

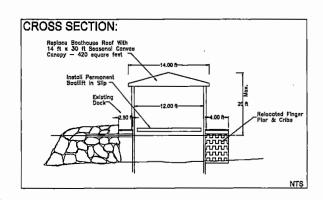
WINNERSSMUKE

Salder Charles Car Ville

Discours after object to a furning at the period of the pe







DEGRUTTOLA PROPERTY
Proposed Conditions 1" = 20'
Meredith, NH 4/4/18

