

## The State of New Hampshire

## **Department of Environmental Services**



#### Clark B. Freise, Assistant Commissioner

May 29, 2017

His Excellency, Governor Christopher T. Sununu and The Honorable Council State House Concord, NH 03301

#### REQUESTED ACTION

Approve The Steven K. Deutsch Trust et. al.'s request to perform the following work on Lake Winnipesaukee, in Gilford. File # 2017-00716. This project will not have significant impact on or adversely affect the values of Lake Winnipesaukee.

Dredge 7.5 cubic yards from 329 square ft. of lakebed to restore water depth within boat slips, repair a 68 linear foot breakwater in two sections (one 6 ft., one 62 ft.) with a 9 ft. gap between them and a 9 ft. gap at the shoreline with an existing attached 5 ft. x 30 ft. cantilevered pier, a 4 ft. x 30 ft. piling pier and a 6 ft. x 30 ft. wharf connected by a 6 ft. x 42 ft. 11 inch cantilevered walkway in an "E" configuration, construct a 6 ft. x 31 ft. piling pier and a 6 ft. x 45 ft. piling pier connected by a 6 ft. x 12 ft. walkway in an "H" configuration, drive two ice clusters and 4 tie-off pilings, and install a seasonal boatlift and two personal watercraft lifts on an average of 310 ft. of frontage along Governor's Island, on Lake Winnipesaukee, in Gilford.

The Department imposed the following conditions as part of this approval:

- 1. All work shall be in accordance with plans by Watermark Marine Construction dated December 1, 2016, as received by NHDES on March 16, 2017.
- This permit is not valid and effective until it has been recorded with the appropriate county Registry of Deeds by the applicant. Prior to starting work under this permit, the permittee shall submit a copy of the recorded permit to the NHDES Wetlands Program by certified mail, return receipt requested.
- 3. All development activities associated with this project shall be conducted in compliance with applicable requirements of RSA 483-B and N.H. Code of Administrative Rules Env-Wg 1400 during and after construction.
- 4. Work shall be carried out in a time and manner to avoid disturbances to migratory waterfowl breeding and nesting areas.
- Appropriate turbidity controls shall be installed prior to construction, shall be maintained during construction such that no turbidity escapes the immediate dredge area and shall remain in place until suspended particles have settled and water at the work site has returned to normal clarity.
- 6. All dredged material shall be placed outside of the areas subject to RSA 482-A. Any spoil material deposited within 250 feet of any surface water shall comply with RSA-483-B.
- 7. Any subdivision of the property frontage will require removal of a sufficient portion of the docking structures to comply with the dock size and density requirements in effect at the time of the subdivision.
- 8. Only those structures shown on the approved plans shall be installed or constructed along this frontage. All portions of the structures, including the breakwater toe of slope, shall be at least 20 ft. from the abutting property lines or the imaginary extension of those lines into the water.

His Excellency, Governor Christopher T. Sununu and The Honorable Council Page 2

- 9. Pilings shall be spaced a minimum of 12 ft. apart as measured piling center to piling center.
- 10. No portion of the piers shall extend more than 45 ft. from the shoreline at full lake elevation (Elev. 504.32).
- 11. All seasonal watercraft lifts shall be removed for the non-boating season.
- 12. Only existing rocks that have fallen from the structure(s) shall be used for the repairs. No additional rocks shall be used, whether obtained from the site or brought to the site.
- 13. The repairs shall maintain the size, location, and configuration of the pre-existing structures.
- 14. All construction-related debris shall be placed outside of areas subject to RSA 482-A jurisdiction.

#### **EXPLANATION**

The NHDES Wetlands Bureau approved this project on April 28, 2017. The NHDES supported its decision with the following findings:

- 1. This project is classified as a major project per Rule Env-Wt 303.02(d), construction of major docking facilities associated with a breakwater.
- 2. The applicant has an average of 310 ft. of shoreline frontage along Governor's Island, on Lake Winnipesaukee.
- 3. A maximum of 5 slips may be permitted on this frontage per Rule Env-Wt 402.13, Frontage Over 75'.
- 4. The proposed docking facilities will provide a total of 5 slips as defined per RSA 482-A:2, VIII and, therefore, meets Rule Env-Wt 402.13.
- 5. The Department finds that because the project is not of significant public interest and will not significantly impair the resources of Lake Winnipesaukee a public hearing under RSA 482-A:8 is not required.

Application file documents are being forwarded to the Governor and Executive Council in connection with their consideration of this matter pursuant to RSA 482-A:3,II.(a) as it is a major project in public waters of the state.

We respectfully submit this request for your consideration.

Clark B. Freise

**Assistant Commissioner** 

CDF/CGA/IsI



# DES COPY

## WETLANDS PERMIT APPLICATION

## Land Resources Management Wetlands Bureau

Check the status of your application: www.des.nh.gov/onestop



K5A/Rule: R5A 482-A/ Env-Wt 100-900					
MAR L'6-7017  ABJOEST  BANGGRESGIEGESMANAGEMENT  ARABEM TM:  Thicker eyour Review Time below, Refer to co	MAR 116 2017	Adm	的心心 of the black and a selection of the		
Standard Review (Minimum, N			Expedited Review (N	linimum Impact o	nly)
24 [PRODECT LOCATIONS Separate applications must be filed with each	himumleballivithaejurisdictlonal impac	swill oc		ıty: <b>Gilford</b>	
TAX MAP: 218	BLOCK: <b>027</b>	LOT: <b>0</b>	00	UNIT: <b>000</b>	
USGS TOPO MAP WATERBODY NAME: Lake Wi	nnipesaukee	□ NA	STREAM WATERSHED SIZE	:	⊠ NA
LOCATION COORDINATES (If known): 43°37'01.	28" N 71°25'53.61" W		☐ Latitude/Longit	ude 🗌 UTM 🗎 :	State Plane
3. PROJECT DESCRIPTION: Provide a brief describution of the project out project. DOINOIS reply, See Attached limited Install a "U" shaped piling dock consist pile ice protection clusters, four fender dockage and breakwater and perform a	space provided below: ing of two 6ft x 45ft dock fingers ar pilings, two seasonal PWC lifts and	nd a 6ft I a singl	x 12ft connecting wa e seasonal boatlift.	kway and insta	ll two three-
4ESHOREUNE FRONTAGE					
NA This lot has no shoreline frontage.	SHORELINE FRONTAGE: 3				
Shoreline frontage is calculated by determin drawn between the property lines, both of w			_	e frontage and a s	traight line
5. RELATED PERMITS, ENFORGEMENT, EME	RGENGY AUTHORIZATION, SHORELAN	), ALTER	ATION OF TERRAIN, ET		
#1996-00688, #1996-02209, #2000-0060	00, #2010-00571, #2011-00300			en e	
6. NATURAL HERITAGE BUREAU & DESIGNA See the Instructions & Required Attachment	NAME OF THE OWNER OF THE PARTY	a & b b	elow: 🖽		14 S.
a. Natural Heritage Bureau File ID: NHB 1	6 <u>3680</u> .				
b. Designated River the project is in ¼ nd date a copy of the application was so	niles of: ent to the <u>Local River Management Adv</u>	; and isory Co	mmittee: Month: D	ay: Year:	_



a Approximentation (p. 4444 *** (EVIZA	N. Carlotte and St. Car	A SECOND SEC	Same of some breaking	12 m 12 m 12 m 1	and the second second of the State Second se		
8. APPLICANT INFORMATION (Desired permit holder)			· · · · · · · · · · · · · · · · · · ·	n 15.4%	garage and the second s		
LAST NAME, FIRST NAME, M.I.: Deutsch, Steven and lane	galata di dikasa da je indonesi dekasa saringi	hidaideena kiilisee kiilise	land of the state of		ر در در د		
TRUST / COMPANY NAME: The Steven K. Deutsch Trust (et al)	MAILING ADD	RESS:		, <u>,</u>	The state of the s		
TOWNCITY: Miami			STATE: FL	z	IP CODE: <b>33156</b>		
EMAIL or FAX: N/A	PHONE: N/A						
ELECTRONIC COMMUNICATION: By initialing here: N/A, I hereby authorize	e NHDES to	communicat	e all matters re	lative to t	his application electronically		
9. PROPERTY OWNER INFORMATION (If different than applicant)	)						
LAST NAME, FIRST NAME, M.I.: Deutsch, Steven and lane				and malteriorisms	1000		
TRUST / COMPANY NAME: The Steven K. Deutsch Trust (et al)	MAILING ADI	ORESS:		ar in the same of			
TOWN/CITY: Miami			STATE: NA	PRIDA	ZIP CODE: <b>33156</b>		
EMAIL or FAX: N/A		PHONE: N/	VA				
ELECTRONIC COMMUNICATION: By Initialing here N/A I hereby authorize	e NHDES to o	ommunicate	all matters re	lative to th	nis application electronically		
10. AUTHORIZED AGENT INFORMATION							
LAST NAME, FIRST NAME, M.I.: Irving, Jamie C.		COMPANY	NAME: Watermark Marine Construction				
MAILING ADDRESS: 1218 Union Avenue	for the first second	and the property			387 200 300		
Control of the Contro	Comprehensive services and	vas same deservoires	eng mananagian cana nagariyay	uze <u>igui zaanesa</u>	ART TO A MANAGEMENT OF THE PROPERTY OF THE PARTY OF THE P		
TOWNCITY: Laconia			STATE: NH	Z	ZIP CODE: <b>03246</b>		
The state of the s	PHONE: 60	3-293-400	-	Z	ZIP CODE: <b>03246</b>		
	l	1001 - 1005 - 110 - 110 - 110 - 110 - 110 - 110 - 110 - 110 - 110 - 110 - 110 - 110 - 110 - 110 - 110 - 110 - 1	O				
EMAIL or FAX: jci@watermarkmarine.com  ELECTRONIC COMMUNICATION: By initialing here JCI_, I hereby authorize  11. PROPERTY OWNER SIGNATURE:  See the Instructions & Required Attachments document for clarification	NHDES to c	ommunicate	III matters rel				
ELECTRONIC COMMUNICATION: By initialing here JCI I hereby authorized the Instructions & Required Attachments document for clarification.  By signing the application, I am certifying that:  1. I authorize the applicant and/or agent indicated on this form to a upon request, supplemental information in support of this permit and a labutters have been identified in accordance with RSA 482-A. I have read and provided the required information outlined in En I have read and understand Env-Wt 302.03 and have chosen the Any structure that I am proposing to repair/replace was either prograndfathered per Env-Wt 101.47.  7. I have submitted a Request for Project Review (RPR) Form (www. (SHPO) at the NH Division of Historical Resources to identify the with the lead federal agency for NHPA 106 compliance.  8. I authorize NHDES and the municipal conservation commission in the lead federal agency for NHPA 106 compliance.  8. I authorize NHDES and the municipal conservation commission in the reviewed the information being submitted and that to the 10. I understand that the willful submission of falsified or misrepresse Environmental Services is a criminal act, which may result in leg 11. I am aware that the work I am proposing may require additional 12. The mailing addresses I have provided are up to date and approforward returned mail.	a NHDES to consider the below the tapplication and in the Ins. 3, I and Environment in the Ins. 3,	w statemer alf in the p tructions a whit 100-9 for the ap cting alten mitted by the dhr/review of historica ne site of the converse ation to the creater of Ni-	all matters rel  all ma	this appl Attachm ect type. Bureau Brail resou project. on is true shire Dep	lication, and to furnish tent document.  or would be considered toric Preservation Office preservation office preservation of the partment of sponsible for obtaining.		

Print name legibly

#### MUNICIPAL SIGNATURES

# 11. CONSERVATION COMMISSION SIGNATURE The signature below certifies that the municipal conservation commission has reviewed this application, and: 1. Waives its right to intervene per RSA 482-A:11; 2. Believes that the application and submitted plans accurately represent the proposed project; and 3. Has no objection to permitting the proposed work.

Print name legibly

#### DIRECTIONS FOR CONSERVATION COMMISSION

- 1. Expedited review ONLY requires that the conservation commission's signature is obtained in the space above.
- 2. Expedited review requires the Conservation Commission signature be obtained prior to the submittal of the original application to the Town/City Clerk for signature.
- 3. The Conservation Commission may refuse to sign. If the Conservation Commission does not sign this statement for any reason, the application is not eligible for expedited review and the application will reviewed in the standard review time frame.

#### 12. TOWN / CITY CLERK SIGNATURE

As required by Chapter 482-A:3 (amended 2014), I hereby certify that the applicant has filed four application forms, four detailed plans, and four USGS location maps with the town/city indicated below.

Town/City Clerk Signature

Gilford 3/13/17

Date

#### DIRECTIONS FOR TOWN/CITY CLERK:

Per RSA 482-A:3,1

◻

- 1. For applications where "Expedited Review" is checked on page 1, if the Conservation Commission signature is not present, NHDES will accept the permit application, but it will NOT receive the expedited review time.
- 2. IMMEDIATELY sign the original application form and four copies in the signature space provided above;
- 3. Return the signed original application form and attachments to the applicant so that the applicant may submit the application form and attachments to NHDES by mail or hand delivery.
- 4. IMMEDIATELY distribute a copy of the application with one complete set of attachments to each of the following bodies: the municipal Conservation Commission, the local governing body (Board of Selectmen or Town/City Council), and the Planning Board; and
- 5. Retain one copy of the application form and one complete set of attachments and make them reasonably accessible for public review.

#### DIRECTIONS FOR APPLICANT:

1. Submit the single, original permit application form bearing the signature of the Town/ City Clerk, additional materials, and the application fee to NHDES by mail or hand delivery.

13. IMPACT AREA: For each jurisdictional area that will be	/has been impacted prouted source for	et and if anolicable !	inear feet of impact					
<u>Permanent</u> : impacts that will remain of		ecano, n applicable, l	mear reet of impact					
Temporary: impacts not intended to remain land will be restored to pre-construction conditions) after the project is complete.  PERMANENT  TEMPORARY								
JURISDICTIONAL AREA	Sq. Ft. / Lin. Ft.		Sq. Ft. / Lin. Ft.					
Forested wetland		ATF		ATF				
Scrub-shrub wetland		ATF		ATF				
Emergent wetland		ATF		ATF				
Wet meadow		ATF		ATF				
Intermittent stream		ATF		ATF				
Perennial Stream / River	1	ATF	1	ATF				
Lake / Pond	329 /	ATF	/	ATF				
Bank - Intermittent stream	/	☐ ATF		ATF				
Bank - Perennial stream / River	1	ATF		ATF				
Bank - Lake / Pond	1	ATF	1.	ATF				
Tidal water	1	ATF	1	ATF				
Salt marsh		ATF .		ATF				
Sand dune		ATF		ATF				
Prime wetland		ATF		ATF				
Prime wetland buffer		ATF	,	ATF				
Undeveloped Tidal Buffer Zone (TBZ)		ATF		ATF				
Previously-developed upland in TBZ		ATF		ATF				
Docking - Lake / Pond	622	ATF		ATF				
Docking - River		ATF		ATF				
Docking - Tidal Water		ATF		ATF				
TOTAL	951 /		/					
14. APPLICATION FEE: See the Instruc	tions & Required Attachments docume	ent for further instruc	tion					
Minimum Impact Fee: Flat fee of	\$ 200		•					
Minor or Major Impact Fee: Calcu		220	v 40.00 A 55.00	-				
}	nent and Temporary (non-docking)	<b>329</b> sq. ft.	_					
Temp	orary (seasonal) docking structure:	sq. ft.	X \$1.00 = \$					
	Permanent docking structure:	<b>622</b> sq. ft.	X \$2.00 = \$ 1,244.00					
	Projects proposing shoreline str	ructures (including do	ocks) add \$200 = \$200.00					
			Total = \$ 1,509.80					
The	Application Fee is the above calculate	d Total or \$200, which	never is greater = \$ 1,509.80					

<u>shoreland@des.nh.gov</u> or (603) 271-2147
NHDES Wetlands Bureau, 29 Hazen Drive, PO Box 95, Concord, NH 03302-0095
<u>www.des.nh.gov</u>



December 5, 2016



# **Deutsch Property**


Gilford, NH

1 inch = 150 Feet

150 300




www.cai-tech.com



Data shown on this map is provided for planning and informational purposes only. The municipality and CAI Technologies are not responsible for any use for other purposes or misuse or misrepresentation of this map.

## **Deutsch Property**



### Legend

- State
- County
- ☐ City/Town
- Interstates
- Turnpikes
- US Routes
- State Routes
- Local Roads



Map Scale

1: 12,000




ONH GRANIT, www.granit.unh.edu Map Generated: 12/5/2016

### Notes

Steven and Iane Deutsch 350 Edgewater Drive, Gilford TM/L #218-027-000 NH Stateplane NAD83 (feet) Easting: 1,046,511.18 Northing: 407,204.37





To:

Jamie Irving Watermark Marine Construction

PO Box 6840 Laconia, NH 03247

From: NH Natural Heritage Bureau

Re:

Review by NH Natural Heritage Bureau of request dated 12/7/2016

NHB File ID: NHB16-3680

Applicant: Steven and lane Deutsch

Date: 12/7/2016

Location:

Tax Map(s)/Lot(s): 218-027-000

Project Description:

Install a "U" shaped piling dock, two three-pile ice


protection clusters, four fender pilings, two seasonal PWC lifts and a single seasonal boatlift. Additionally repair existing piling dock and breakwater and dredge +/-329 sq.

ft. for access into boatslip...

The NH Natural Heritage database has been checked for records of rare species and exemplary natural communities near the area mapped below. The species considered include those listed as Threatened or Endangered by either the state of New Hampshire or the federal government. We currently have no recorded occurrences for sensitive species near this project area.

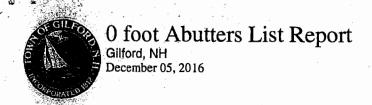
A negative result (no record in our database) does not mean that a sensitive species is not present. Our data can only tell you of known occurrences, based on information gathered by qualified biologists and reported to our office. However, many areas have never been surveyed, or have only been surveyed for certain species. An on-site survey would provide better information on what species and communities are indeed present.

This report is valid through 12/6/2017.



## MAP OF PROJECT BOUNDARIES FOR NHB FILE ID: NHB16-3680





### Subject Property:

Parcel Number:

218-027-000

CAMA Number:

218-027-000

Property Address: 350 EDGEWATER DR

Mailing Address:

DEUTSCH, IANE D TRUST & DEUTSCH,

STEVEN K TRUST

MIAMI, FL 33156

**Abutters:** 

Parcel Number:

12/5/2016

218-026-000

CAMA Number:

218-026-000

Property Address: 342 EDGEWATER DR

Parcel Number:

218-028-000 218-028-000

CAMA Number:

Property Address: 360 EDGEWATER DR

Mailing Address:

MACONE, THOMAS J & DEBRA J

TRUSTEES MACONE REALTY TRUST

STONEHAM, MA 02180


Mailing Address:

SMITH, RODNEY & KARLA TRUSTEES

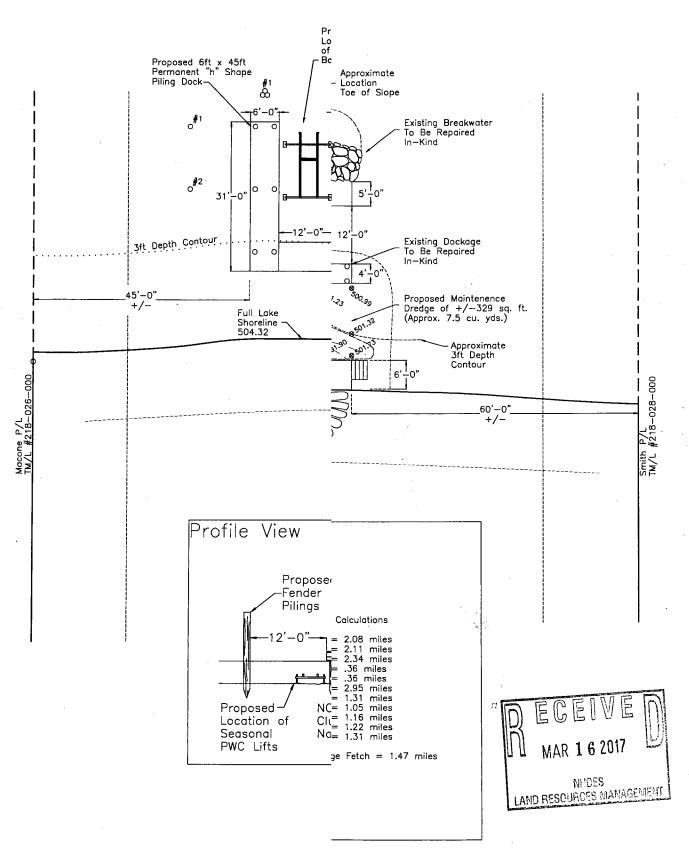
SMITH FAMILY REV TRUST

BOXFORD, MA 01921











Deutsch Property Gilford, NH 12/01/16 1" = 20'