

The State of New Hampshire

Department of Environmental Services 12:46 I



Robert R. Scott, Commissioner

June 3, 2019

His Excellency, Governor Christopher T. Sununu and The Honorable Council State House Concord, NH 03301

REQUESTED ACTION

Approve James and Susan Scarborough Living Trust's request to perform the following work on Lake Winnipesaukee in Wolfeboro. File # 2018-03583. This project will not have significant impact on or adversely affect the values of Lake Winnipesaukee.

Modify an existing crib supported docking system consisting of an 8.9 foot x 46.0 foot, a 9.6 foot x 38.6 foot and a 5.10 x 21.3 dock finger connected by an irregular shaped walkway along the shore and reconfigure to final dock dimensions consisting of 9.6 foot x 35.6 foot, 6 foot x 30 foot, and 6 foot x 34 foot piers connected by an irregular shaped walkway; install 4 piles for a boatlift and dredge no more than 6 cubic yards of lakebed over an area no greater than 180 square feet to provide safe access to an existing 19 foot x 33 foot dug-in boathouse on an average of 319 linear feet of frontage along Lake Winnipesaukee on Springfield Point in Wolfeboro.

The New Hampshire Department of Environmental Services (NHDES) imposed the following conditions as part of this approval:

- 1. All work shall be in accordance with revised plans by Watermark Marine Construction revision dated March 29, 2019 and as received by the NH Department of Environmental Services ("the department") on April 2, 2019.
- 2. This permit is not valid and effective until it has been recorded with the appropriate county Registry of Deeds by the applicant. Prior to starting work under this permit, the permittee shall submit a copy of the recorded permit to the department Wetlands Bureau by certified mail, return receipt requested.
- 3. All development activities associated with this project shall be conducted in compliance with applicable requirements of RSA 483-B and N.H. Code of Administrative Rules Env-Wq 1400 during and after construction.
- 4. Work shall be carried out in a time and manner to avoid disturbances to migratory waterfowl breeding and nesting
- Appropriate turbidity controls shall be installed prior to construction, shall be maintained during construction such that no turbidity escapes the immediate dredge area and shall remain until suspended particles have settled and water at the work site has returned to normal clarity.
- 6. Appropriate siltation and erosion controls shall be in place prior to construction, shall be maintained during construction, and shall remain until the area is stabilized. Temporary controls shall be removed once the area has been stabilized.
- 7. All dredged and excavated material and construction-related debris shall be placed outside of the areas subject to RSA 482-A. Any spoil material deposited within 250 feet of any surface water shall comply with RSA-483-B.
- 8. Any subdivision of the property frontage will require removal of a sufficient portion of the docking structures to comply with the dock size and density requirements in effect at the time of the subdivision.

- 9. Only those structures shown on the approved plans shall be installed or constructed along this frontage. All portions of the structures shall be at least 20 feet from the abutting property lines or the imaginary extension of those lines into the water.
- 10. The owner understands and accepts the risk that if this facility requires dredging to maintain a minimum slip depth of 3 feet more frequently than once every 6 years, or is shown to have an adverse impact on abutting frontages, it shall be subject to removal.
- 11. This facility is permitted with the condition that future maintenance dredging, if needed, shall not be permitted more frequently than once every 6 years, and that a new permit shall be required for each dredge activity.
- 12. No person undertaking any activity shall cause or contribute to, or allow the activity to cause or contribute to, any violations of the surface water quality standards in RSA 485-A and Env-Wq 1700.
- 13. This permit shall not preclude the department from initiating appropriate action if the department later determines that any of the structures depicted as "existing" on the plans submitted by or on behalf of the permitted were not previously permitted or grandfathered.
- 14. No work is authorized to the existing boathouse.

EXPLANATION

The NHDES approved this project on April 29, 2019. The NHDES supported its decision with the following findings:

- 1. This is a major impact project per Administrative Rule Env-Wt 303.02(d), modification of a docking systems that provided 5 boat slips.
- 2. The applicant has provided evidence which demonstrates that this proposal is the alternative with the least adverse impact to areas and environments under the department's jurisdiction per Rule Env-Wt 302.03.
- 3. The applicant has demonstrated by plan and example that each factor listed in Rule Env-Wt 302.04(a) Requirements for Application Evaluation, has been considered in the design of the project.
- 4. The applicant has an average of 318 feet of shoreline frontage along Lake Winnipesaukee.
- 5. The proposed docking facility will provide 5 slips as defined per RSA 482-A:2, VIII and therefore meets Rule Env-Wt 402.13.
- 6. The existing 8.9 foot x 46.0 foot, 9.6 foot x 38.6 foot and 5.10 x 21.3 piers connected by an irregular shaped walkway fails to conform to the 6 foot maximum width of structure allowed pursuant to Rule Env-Wt 402.03, Dimensions, and the standards for construction of a permanent dock as established in Rule Env-Wt 402.06, Permanent Docks, and therefore, is subject to Rule Env-Wt 402.21, Modification of Existing Structures.
- 7. The applicant has requested a waiver of Rule Env-Wt 402.21 to modify the existing 8.9 foot x 46.0 foot, 9.6 foot x 38.6 foot and 5.10 x 21.3 piers connected by an irregular shaped walkway as provided underpart Rule Env-Wt 204, Waivers.
- 8. The applicant has proposed an overall reduction in docking surface.
- 9. The applicant has demonstrated that granting the waiver will have no adverse effect on the environment, natural resources of the state, public health, public safety, nor impacts to abutting properties more significant than that which would result from complying with the rule as required to meet Rule Env-Wt 204.05, Criteria, (a)(1).
- 10. The applicant has demonstrated that strict compliance with Rule Env-Wt 402.21 will provide no benefit to the public and will provide both an operational and economic impact to the applicant as required to meet Rule Env-Wt 204.05, Criteria, (a)(2).
- 11. The request for a waiver meet the requirements of Rule Env-Wt 204.05, Criteria, and therefore, the waiver Rule Env-Wt 402.21 is granted.

His Excellency, Governor Christopher T. Sununu and The Honorable Council Page 3

12. The department finds that because the project is not of significant public interest and will not significantly impair the resources of Lake Winnipesaukee a public hearing under RSA 482-A:8 is not required.

Application file documents are being forwarded to the Governor and the Executive Council in connection with their consideration of this matter pursuant to RSA 482-A:3,II.(a) as it is a major project in public waters of the state.

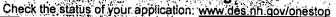
Respectfully submitted,

Róbert R. Scott Commissioner



WETLANDS PERMIT APPLICATION

Water:Division/ Wetlands Bureau Land Resources Management





WISERSAURUB RSAURVAPENUOVIIIONUON	10 1 a 2 a 2 a 2 a 2 a 2 a 2 a 2 a 2 a 2 a	ation: <u>www.des.nh.go</u>	v/onestop	24
	WPLETE		F12018	(-03583)
NOV.2:9:2018 W	/ _{4.} 2.9, ₈ 2018,	Adminis		
NHD89%	Chly Services	c _n		36-
LAND RESOURCES MANAGEMENT	A PARAMETER E L'ARA BRANCOR DO BRANCA L'ARA		huas /	5bC
A REVIEW TIME indicate Voluereview aline of	olow-lo determine r	view time refer to a	ldance bocument/Aviol-instr	velions .
⊠ Standard Review (Minimum, Minor or N	Major Impact)	☐ Exped	ited Review (Minimum Impa	ct only)
2. MinicAtion requirement: (Indugations required a Minication are Apolicati	on meeting milstock	ilionali lo suaminada		
havinga to sast recomb estacks selected the pare	minetralitication is	Required Electrically A	sked Oresilon	c e e
Mitigation Pre Application Meeting Date: ☑ N/A - Mitigation is not required	Month: 'Dày:	Year:		
S PROJECT OCATION				
Separate welland permit applications in use be so ADDRESS 177 Spingfield Point Road	omitted for each mur	nopalicznacweranea	with the control of the state o	
TAX MAP: 259 BLOCK:	002	LOT: 000	TOWN/CITY Wolfebo	
USGS TOPO MAP WATERBODY NAME: Lake Winni	37.4		UNIT: 000	
LOCATION COORDINATES (If known): Easting: 1,10			AM WATERSHED SIZE:	
4 PROJECTOES CRIETION 1	3,407.03 NOILIIII 9.38	,,0/9.34	tude/Longitude 🗖 UTM 🛭 S	tate Plane
Provide a lime des appliques a la gatie a authoria	libe scope or worked	Ariego et alfronalismen	e e sheere kommune aste	rile de voies estados.
AGENT CONTROLLED AND A CONTROL OF THE CONTROL OF TH	respace provided in	Clow		
Reconfigure existing dockage and permanent cano boatlift. Additionally, dredge accumulated sedimen	py with a net reduction it from interior and exi	n in construction surfa- terior of existing boath	ce. New dockage to include a ouse.	piling supported
			white wife and	
5 SHORELINE FRONTAGE N/A This does not have shoreline frontage.				
Shoreline frontage is calculated by determining the		RELINE FRONTAGE:		
straight line drawn between the property lines, bo	th of which are meas	ured at the normal hig	h water line:	
6 REPATEDINIDES LANDIRES OUTOES MA	AMERICA (VENERAL)	VAPPLICATIONS AS	SOCIATED WITH THE PRO	electric de la company
Bleaseindicaterrany.orthe.iollowing.petrille.jpil Roydetermine.irouters.and.resources.Managemi	ic nous are negotice. In UR entitlis are negotic	antynde tulled une s ledz jeles lodne bantil	atus (Adhesandileato) (* 15). Resources (Janetre menov)	oleane
remit type	Permit Required	File Number	Permit Application Status	3.
Alteration of Terrain Permit Per RSA 485-A:17 Individual Sewerage Disposal per RSA 485-A:2	☐ YES ☒ NO ☐	• —	☐ APPROVED ☐ PENI	
Subdivision Approval Per RSA 485-A Shoreland Permit Per RSA 483-B	☐ YES ☒ NO		APPROVED PENI	DING DENIED
C VALURAD HERITAGE BUREAU & DESIGNA			APPROVED PEN	DING DENIED
See the instructions is Required Allegaments do	យរាមរៀងលំខាន់ប្រើប៉ុស្វែា	to complète a & bla	iow - Top -	
a. Natural Heritage Bureau File ID: NHB <u>18</u> - ;	3313		70,00	And the state of t
b. Designated River the project is in ¼ miles		• •	nd	
date a copy of the application was sent to	the Local River Mana	agement Advisory Cor	<u>nmittee</u> : Month: Day: _	Year:
	· · · · · · · · · · · · · · · · · · ·			

-	8. APPLICANT INFORMATION (Desired permit holder)	**************************************			=====		
ļ	LAST NAME, FIRST NAME, M Scarborough, James and Susa	in					
*	TRUST / COMPANY NAME: James and Susan Scarborough Lh	ing Trust MAILING ADDRESS 177	Springbeld Po	sint Road			
	TOWNCITY Wolfeboro		STATE NH	ZIP CODE: 03894			
	EMAIL or FAX INA	PHONE: N/A					
-	ELECTRONIC COMMUNICATION: By initialing here: N/A I hereb	A A COLOR DE	1 —	ti the mailteation of the			
-	The state of the s		I Mane's Ician	a m nis appresson electroris	-oly		
9. PROPERTY OWNER INFORMATION (if different than applicant)							
	LAST NAME, FRST NAME, M.I. Scarborough, James and Susa	an	•				
	TRUST / COMPANY NAME: James and Susan Scarborough Liv	ring Trust MAILING ADDRESS: 177	Springfield P	oint Road			
	TOWNCITY Welfaboro		STATE NH	ZIP CODE: 03894			
	EMAIL OF FAX: N/A	PHONE: N		an atau ya a cama wana sa mada wana sa ar A	'		
٠.	Country of Proc. 1970	FRONC N	? 	•			
	ELECTRONIC COMMUNICATION: By initiating here: N/A. I here!	by authorize NHDES to communicate a	Il matters relati	vé to this application electroni	cally		
	10. AUTHORIZED AGENT INFORMATION						
	LAST NAME, FIRST NAME, M.I., Irving, Jamie C.	COMPANY	NAME: Water	mark Marine Construction			
	MAILING ADDRESS: 1218 Union Avenue	`	$t = \sqrt{c}$				
			CTATE MA	ZIP CODE: 03246 .			
	TOMNICITY: Latinia		STATE NH	21P CODE. 03246 .	,		
	EMAIL of FAX: jei@eatermarkmerine.com	PHONE: 603-293-4000		; c			
•	ELECTRONIC COMMUNICATION By Initiating here JCI. I hereby	y authorize NHDES to communicate al	matters relativ	e to this application electronic	2lly		
	11. PROPERTY OWNER SIGNATURE: See the Instructions & Required Attachments document for	clarification of the below statemen	nts				
	By signing the application, I am certifying that:						
	1. I authorize the applicant and/or agent indicated on the		rocessing of	this application, and to furr	nish		
	upon request, supplemental information in support of the support o		nd Required	Attachment document.	•		
	3. All abutters have been identified in accordance with	RSA 482-A:3, I and Env-Wt 100-9	00.				
	I have read and provided the required information of I have read and understand Env-Wt 302.03 and have	大手心的 抗性心病 "我,这一点说话,只是一致,不知为什么好的。""我就没有这样我,就还		ст туре.			
	6. Any structure that I am proposing to repair/replace v	vas either previously permitted by	he Wetlands	Bureau or would be consid	sered		
	grandfathered per Env-Wt 101.47. 7. I have submitted a Request for Project Review (RPI						
	(SHPO) at the NH Division of Historical Resources with the lead federal agency for NHPA 108 complian		V archeologic	cal resources while coordin	ating		
	8. I authorize NHDES and the municipal conservation	commission to inspect the site of t					
	I have reviewed the information being submitted and Uniderstand that the willful submission of faistfied or						
	Environmental Services is a criminal act, which may	y result in legal action.	•	,	- <u>-</u> -		
	I am aware that the work I am proposing may require The mailing addresses I have provided are up to da forward returned mail.						
	- Sanut Resource	JAMES R SCARBOR	MIGH	6,2,18			
	Sissu Crarb Day	JAMES R SCARBORD	UŒH	Date			

MUNICIPAL SIGNATURES

12. CONSERVATION COMMISSION SIGNATURE The signature below certifies that the municipal conservation commission has reviewed this application, and: 1. Waives its right to intervene per RSA 482-A.11; 2. Believes that the application and submitted plans accurately represent the proposed project; and									,	
3. Ha	s no objection to	permitting	the propos	ed wor	k.	resent the pit	pposed pi	ojeci, and		
- , - ,						,	· .			

Print name legibly

DIRECTIONS FOR CONSERVATION COMMISSION

- 1. Expedited review ONLY requires that the conservation commission's signature is obtained in the space above.
- 2. Expedited review requires the Conservation Commission signature be obtained **prior** to the submittal of the original application to the Town/City Clerk for signature.
- 3. The Conservation Commission may refuse to sign. If the Conservation Commission does not sign this statement for any reason, the application is not eligible for expedited review and the application will be reviewed in the standard review time frame.

13. TOWN / CITY CLERK SIGNATURE

As required by Chapter 482-A:3 (amended 2014), I hereby certify that the applicant has filed four application forms, four detailed plans, and four USGS location maps with the town/city indicated below.

atricia M. Waterman

Datrice M. Waterman

Print name legibly

TOWN/CITY NO FELOWS

11-26-18

Date

DIRECTIONS FOR TOWN/CITY CLERK:

Per RSA 482-A.3,1

- 1. For applications where "Expedited Review" is checked on page 1, if the Conservation Commission signature is not present, NHDES will accept the permit application, but it will NOT receive the expedited review time.
- 2. IMMEDIATELY sign the original application form and four copies in the signature space provided above;
- 3. Return the signed original application form and attachments to the applicant so that the applicant may submit the application form and attachments to NHDES by mail or hand delivery.
- 4. IMMEDIATELY distribute a copy of the application with one complete set of attachments to each of the following bodies: the municipal Conservation Commission, the local governing body (Board of Selectmen or Town/City Council), and the Planning Board; and
- 5. Retain one copy of the application form and one complete set of attachments and make them reasonably accessible for public review.

DIRECTIONS FOR APPLICANT:

1. Submit the single, original permit application form bearing the signature of the Town/ City Clerk, additional materials, and the application fee to NHDES by mail or hand delivery.

Irm@des.nh.gov or (603) 271-2147
NHDES Wetlands Bureau, 29 Hazen Drive, PO Box 95, Concord, NH 03302-0095
www.des.nh.gov

The Application Fee is the above calculated Total or \$200, whichever is greater = \$236.00

September 15, 2018

or misuse or misrepresentation of this map,

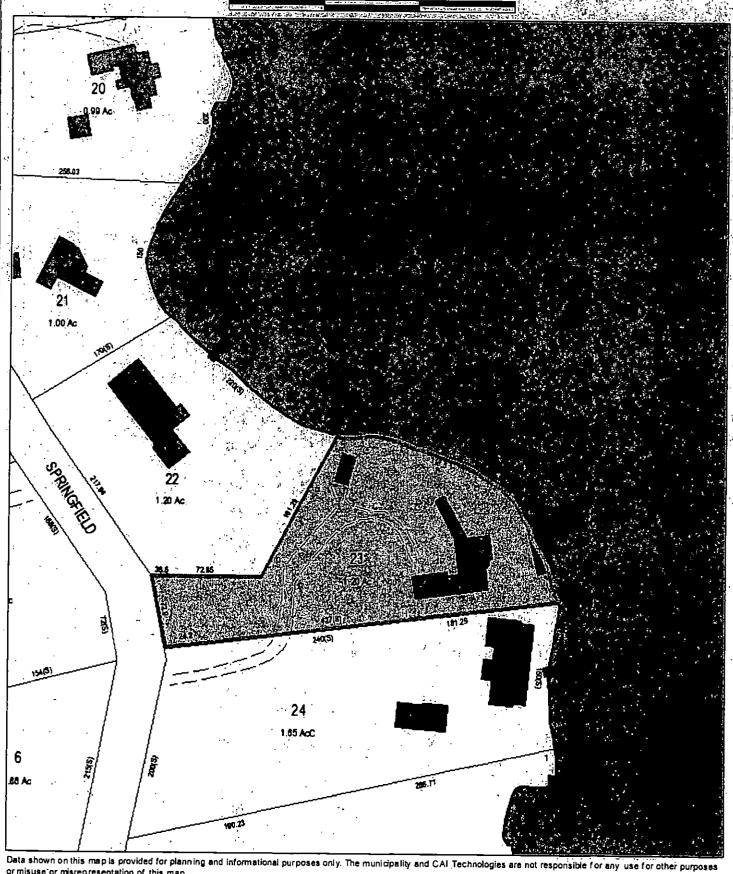



Scarborough Property Wolfeboro NH

1 inch = 100 Feet



www.cai-tech.com







NEW HAMPSHIRE NATURAL HERITAGE BUREAU NHB DATACHECK RESULTS LETTER

To:

Jamie Irving ; 1218 Union Avenue Laconia, NH 03246

From:

NH Natural Heritage Bureau

Date:

10/31/2018 (valid for one year from this date)

Re:

Review by NH Natural Heritage Bureau of request submitted 10/24/2018

NHB File ID:

James and Susan

Location: Wolfeboro

Tax Mabs: 259-023-000

Reconfigure existing dockage and permanent canopy with a net reduction in construction surface. New dockage to include a piling upported boatlift. Additionally, dredge accumulated sediment from a derior of existing boathouse.

The NH Natural Heritage days has been checked by staff of the NH Natural Heritage Bureau and/or the NH Nongame and Endangered Species Program for records of rare species and exemplary natural communities near the area mapped below. The species considered include those listed as Threatened or Endangered by either the state of New Hampshire or the federal government.

It was determined that, although there was a NHB record (e.g., rare wildlife, plant, and/or natural community) present in the vicinity, we do not expect that it will be impacted by the proposed project. This determination was made based on the project information submitted via the NHB Datacheck Tool on 10/24/2018, and cannot be used for any other project.

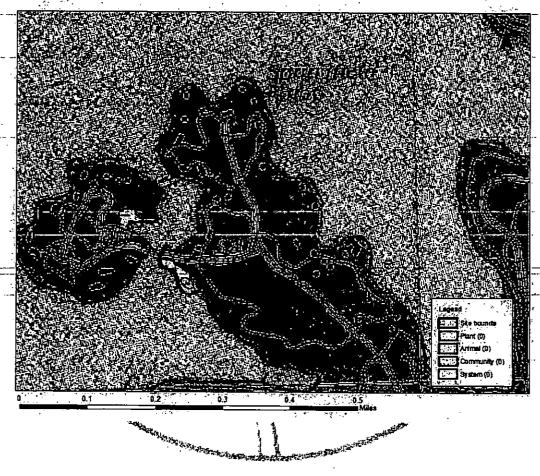


NEW HAMPSHIRE NATURAL HERITAGE BUREAU NHB DATACHECK RESULTS LETTER

MAP OF PROJECT BOUNDARIES FOR: NHB18-3313



NHB18-3313



Department of Natural and Cultural Resources Division of Forests and Lands (603) 271-2214 fax: 271-6488

DNCR/NHB 172 Pembroke Rd. Concord, NH 03301

0 foot Abutters List Report Wolfeboro, NH September 15, 2018

Subject Property:

Parcel Number: 259-023-000 CAMA Number: 259-023-000

Property Address: 177 SPRINGFIELD POINT RD

Mailing Address: SCARBOROUGH JAMES & SUSAN LIVI

SCARBOROUGH JAMES & SUSAN TRTS

177 SPRINGFIELD POINT ROAD

WOLFEBORO, NH 03894

Abutters:

Parcel Number: CAMA Number:

259-022-000

259-022-000 Property Address:

179 SPRINGFIELD POINT RD

Mailing Address: WHITE BRANDON C RVCBL TRUST 20

WHITE BRANDON C TRUSTEE

Parcel Number: CAMA Number:

259-024-000

259-024-000

Property Address: 175 SPRINGFIELD POINT RD

Mailing Address: SCARBOROUGH WOLFE HOLDINGS LLC

